

### **COMMERCIAL IN CONFIDENCE**

Macquarie Generation – Project Symphony

# **Bayswater Power Station**

**Preliminary Environmental Site Assessment** 

Ref: 0213879RP01\_DRAFTRev02

October 2013



#### COMMERCIAL IN CONFIDENCE

# **Bayswater Power Station**

Approved by:	Joseph Ferring
Position:	Project Manager
Signed:	DRAFT
Date:	18 October 2013
Approved by:	Matthew Klein
Position:	Managing Partner - Asia Pacific
	Transaction Services
Signed:	DRAFT
Date:	18 October 2013

Preliminary Environmental Site Assessment

Macquarie Generation - Project Symphony

October 2013

 $Environmental\ Resources\ Management\ Australia\ Pty\ Ltd\ Quality\ System$ 


0213879RP01\_DRAFT Rev02

www.erm.com

This disclaimer, together with any limitations specified in the report, apply to use of this report. This report was prepared in accordance with the contracted scope of services for the specific purpose stated and subject to the applicable cost, time and other constraints. In preparing this report, ERM relied on: (a) client/third party information which was not verified by ERM except to the extent required by the scope of services, and ERM does not accept responsibility for omissions or inaccuracies in the client/third party information; and (b) information taken at or under the particular times and conditions specified, and ERM does not accept responsibility for any subsequent changes. This report has been prepared solely for use by, and is confidential to, the client and ERM accepts no responsibility for its use by other persons. This report is subject to copyright protection and the copyright owner reserves its rights. This report does not constitute legal advice.

# Annex D

Results of Background Searches



IN2 Light Industrial

R1 General Residential

R5 Large Lot Residential

RE1 Public Recreation

RE2 Private Recreation

RU1 Primary Production

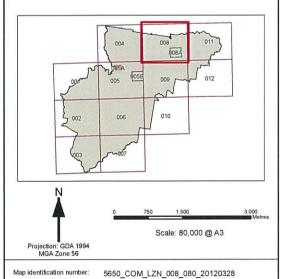
RU3 Forestry

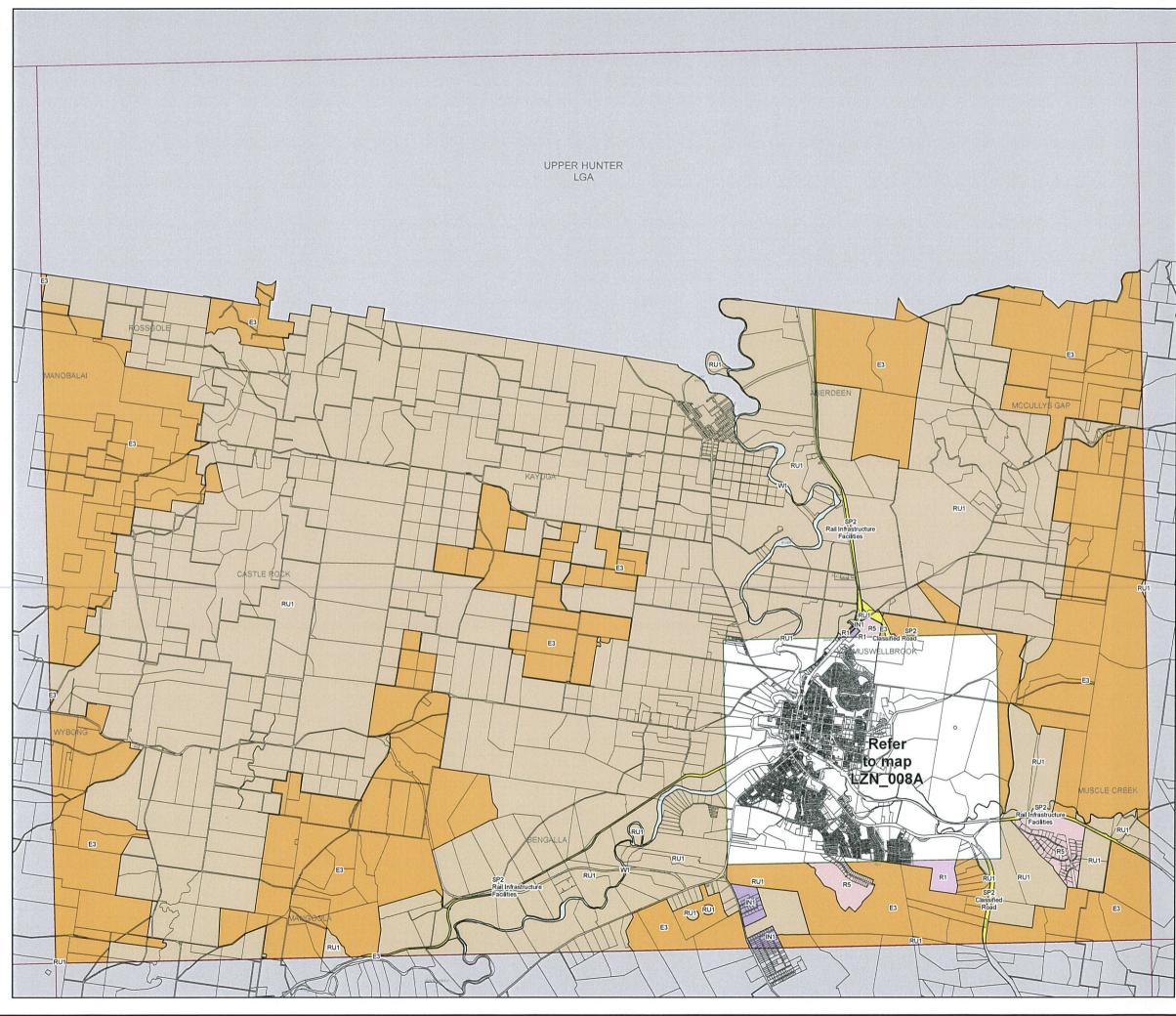
RU5 Village

SP2 Infrastructure

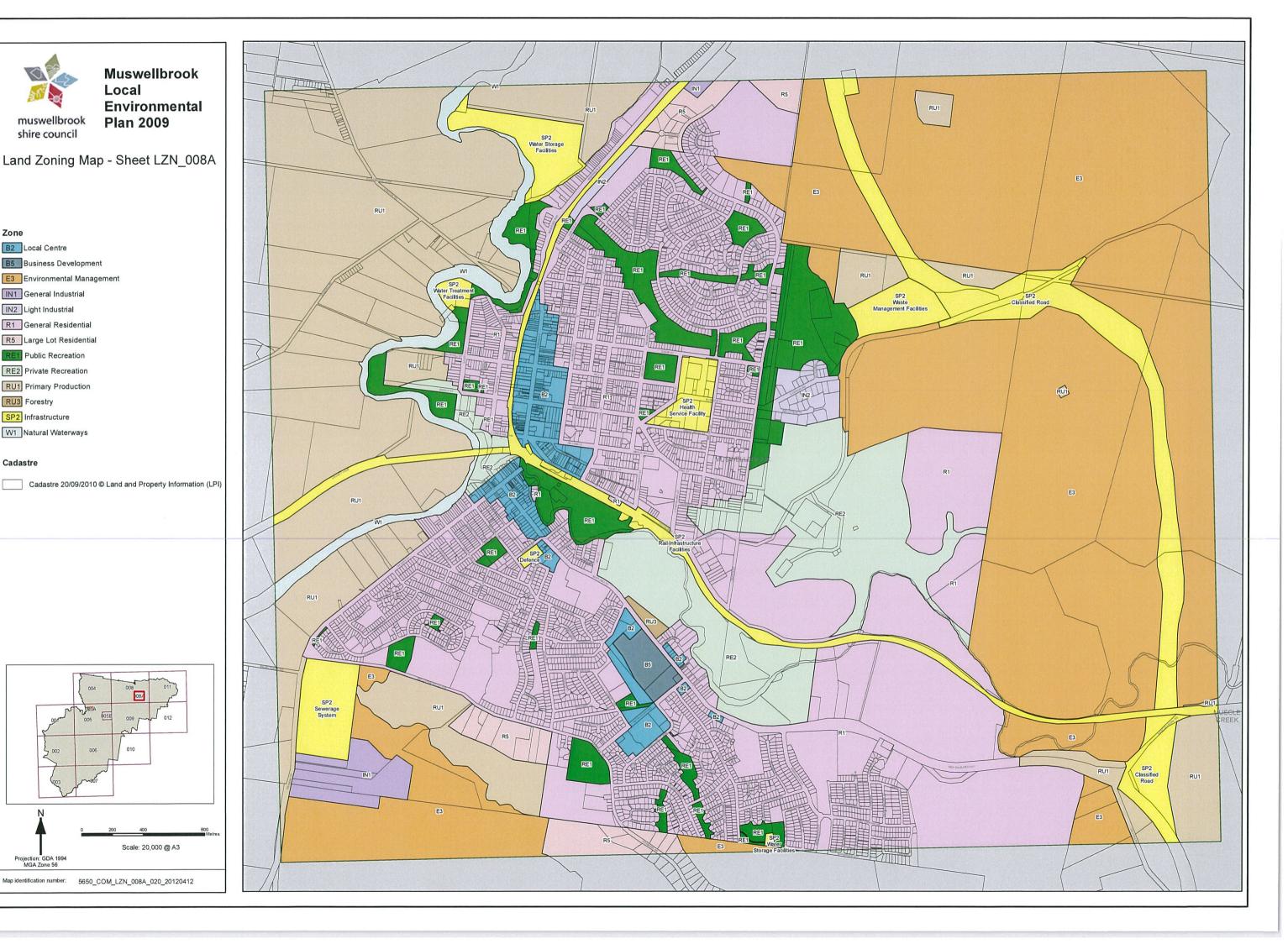
W1 Natural Waterways

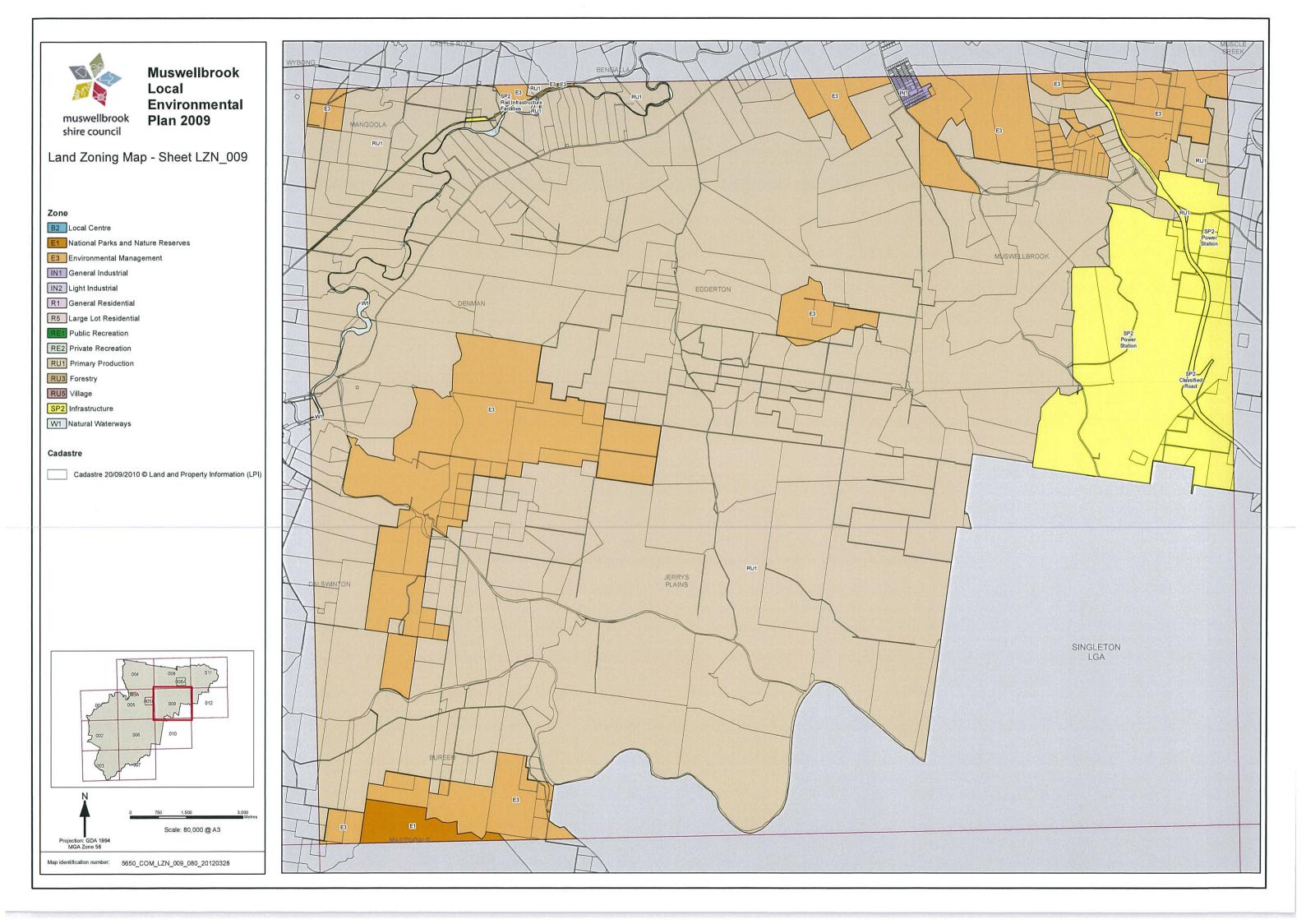
#### Cadastre

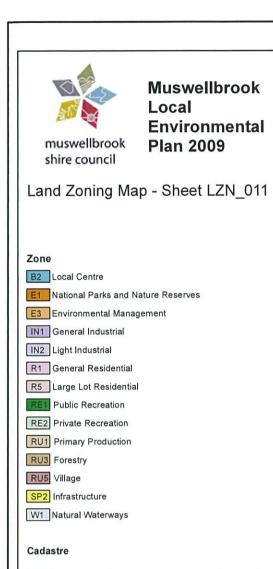


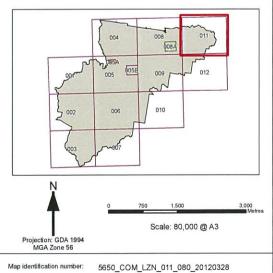


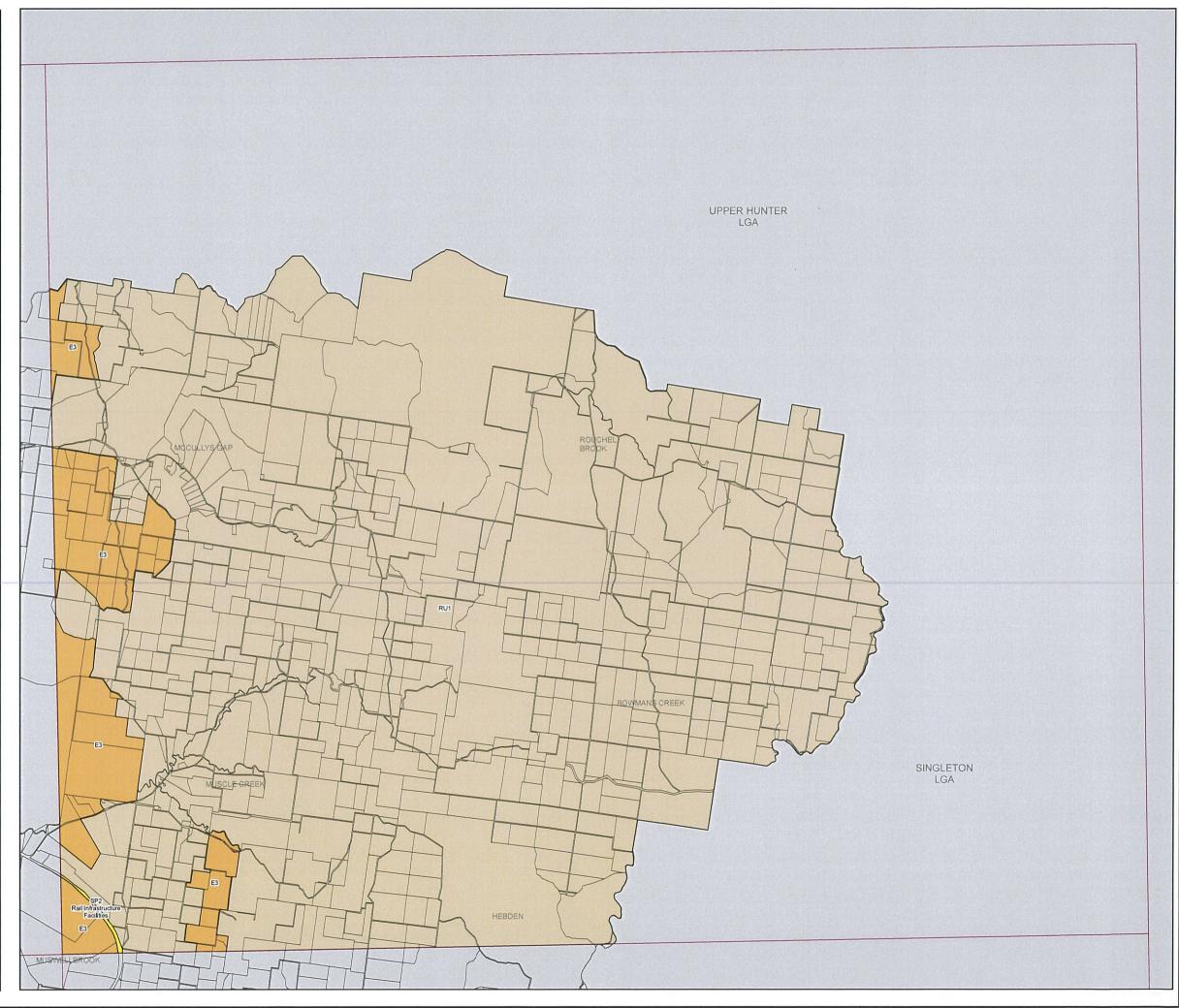


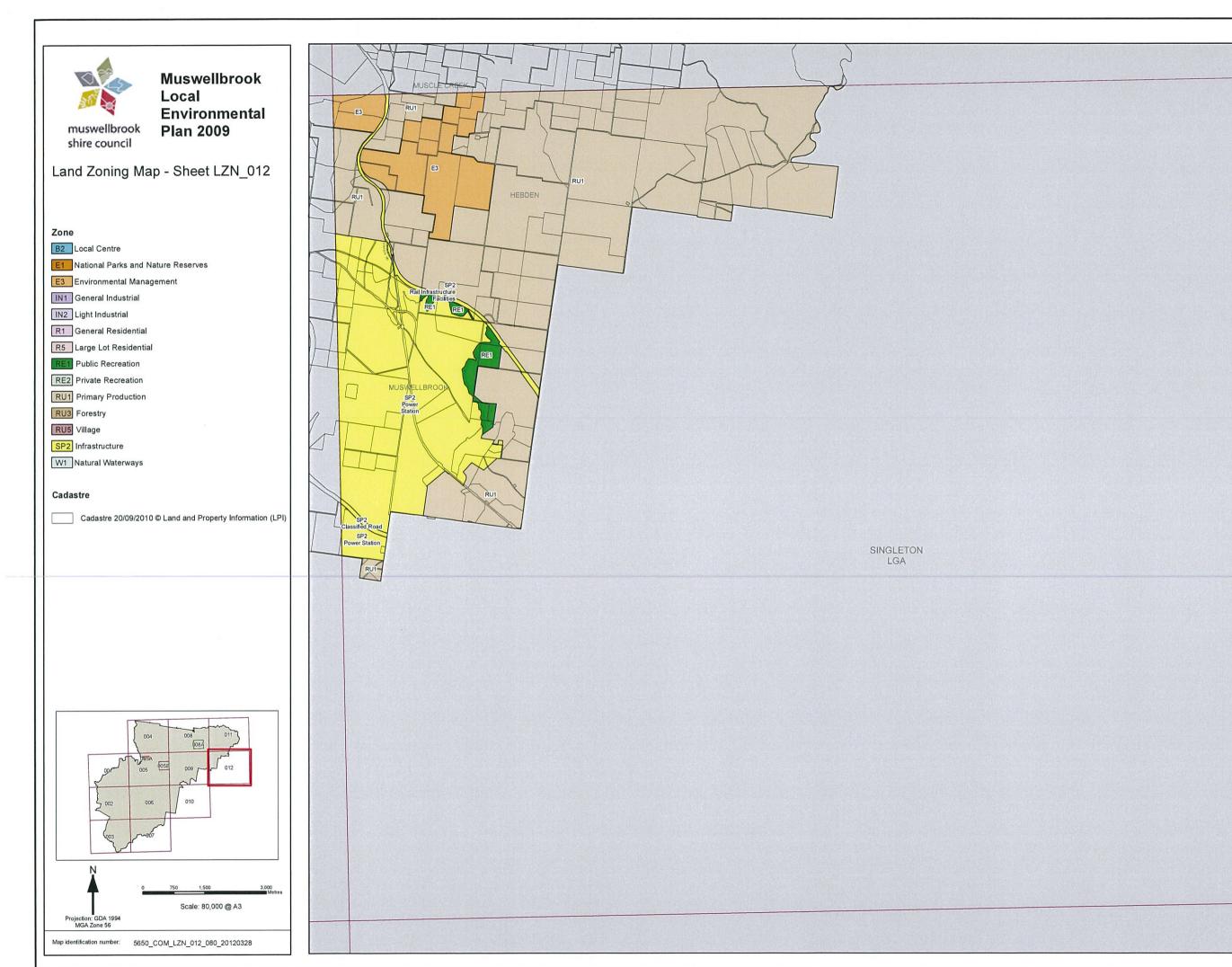










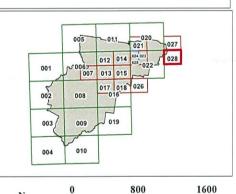


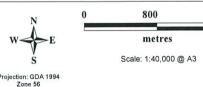


# Muswellbrook Local Environmental Plan 2009

## Land Zoning Map - Sheet LZN-028

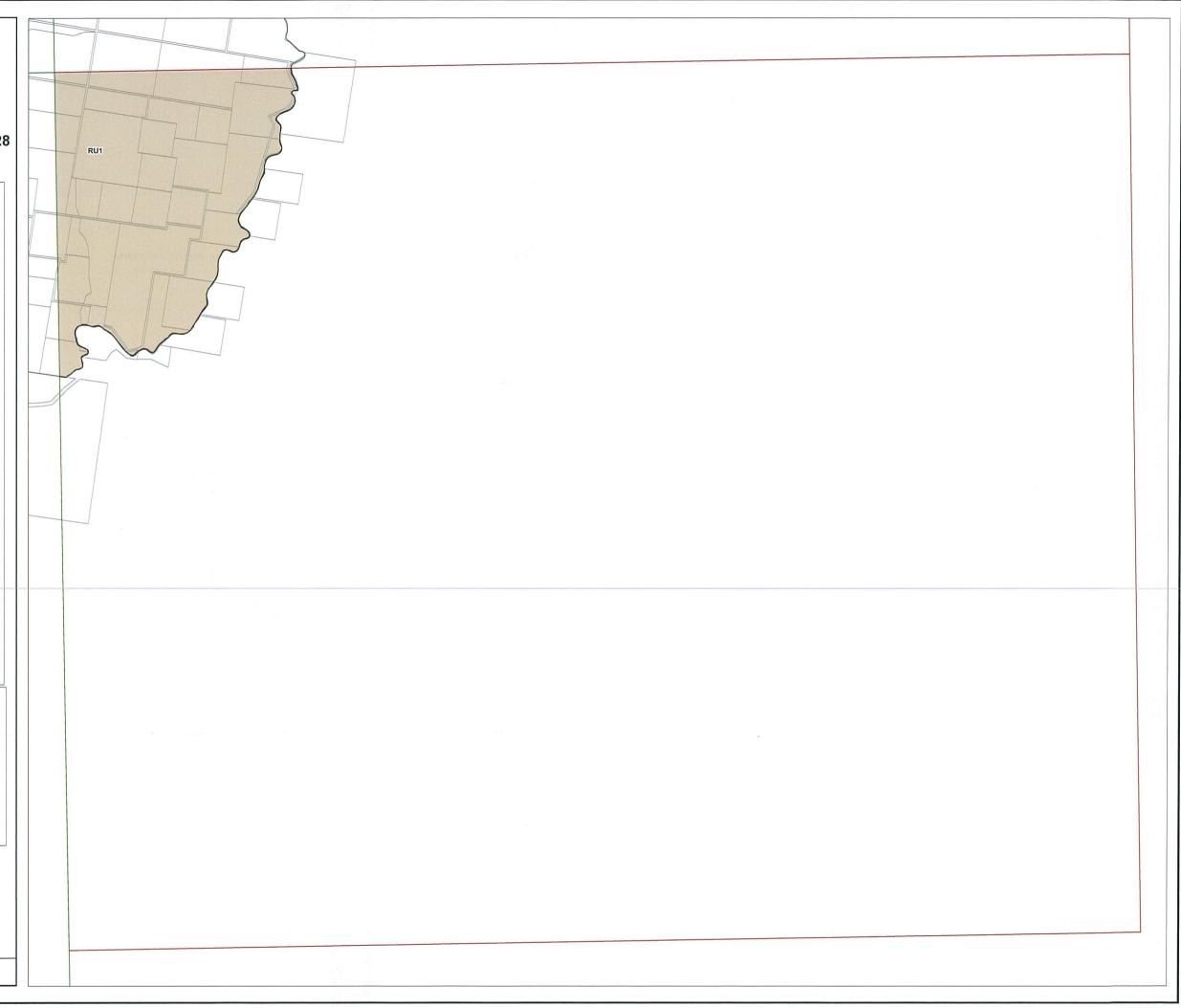






Map Identification Number

5650\_COM\_LZN\_028\_040\_20090317





shire council

Muswellbrook Local Environmental Plan 2009

Land Zoning Map - Sheet LZN\_008

### Zone

B2 Local Centre

E1 National Parks and Nature Reserves

E3 Environmental Management

IN1 General Industrial

IN2 Light Industrial

R1 General Residential

R5 Large Lot Residential

RE1 Public Recreation

RE2 Private Recreation

RU1 Primary Production

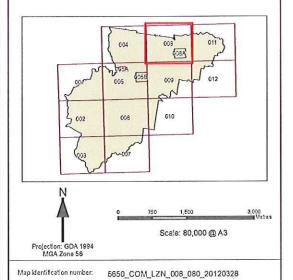
RU3 Forestry

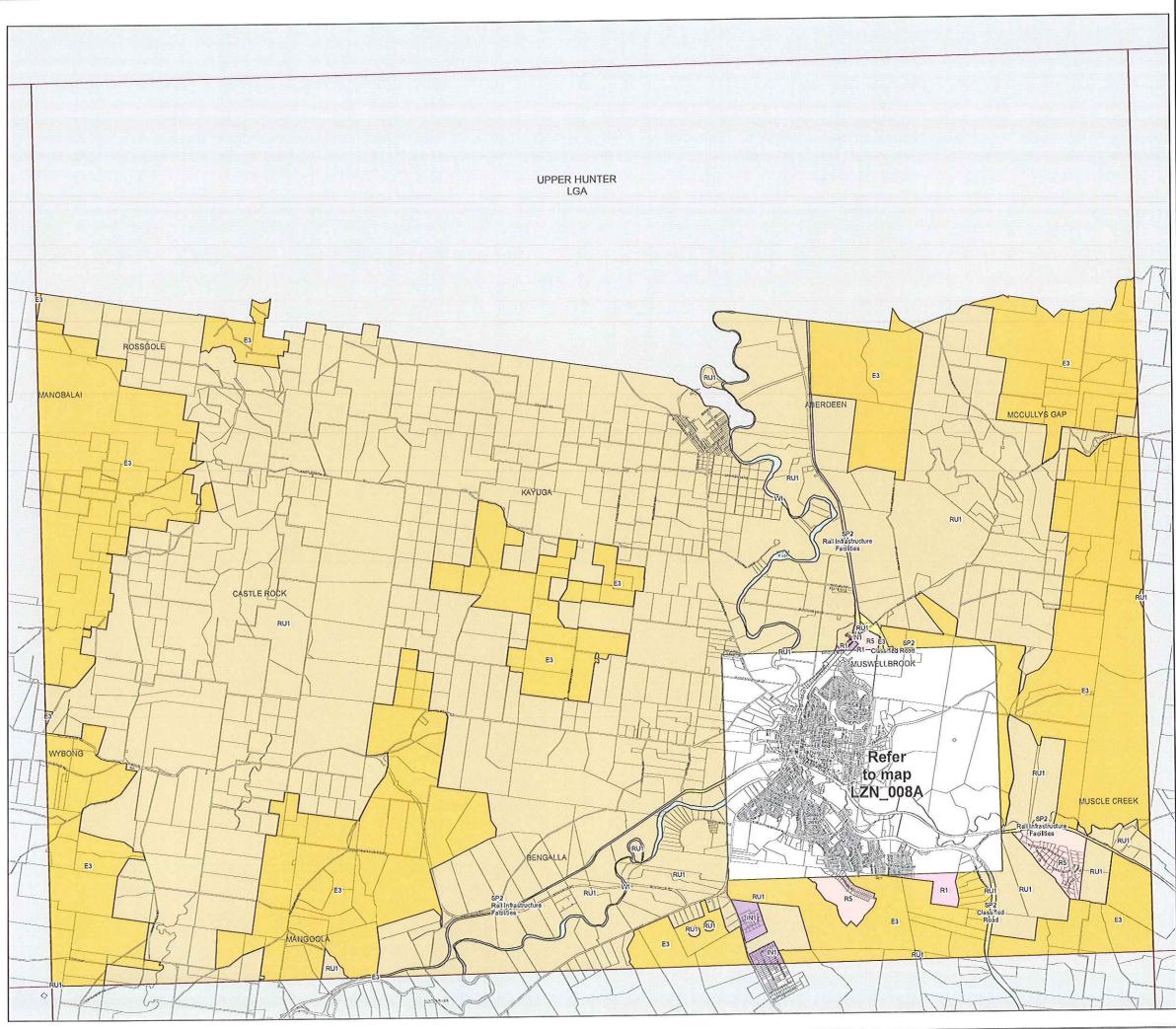
RU5 Village

SP2 Infrastructure

W1 Natural Waterways

### Cadastre







shire council

Muswellbrook Local Environmental Plan 2009

Land Zoning Map - Sheet LZN\_008A

## Zone

B2 Local Centre

B5 Business Development

E3 Environmental Management

IN1 General Industrial

IN2 Light Industrial

R1 General Residential

R5 Large Lot Residential

RE1 Public Recreation

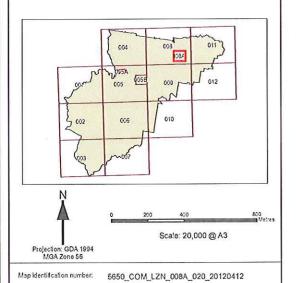
RE2 Private Recreation

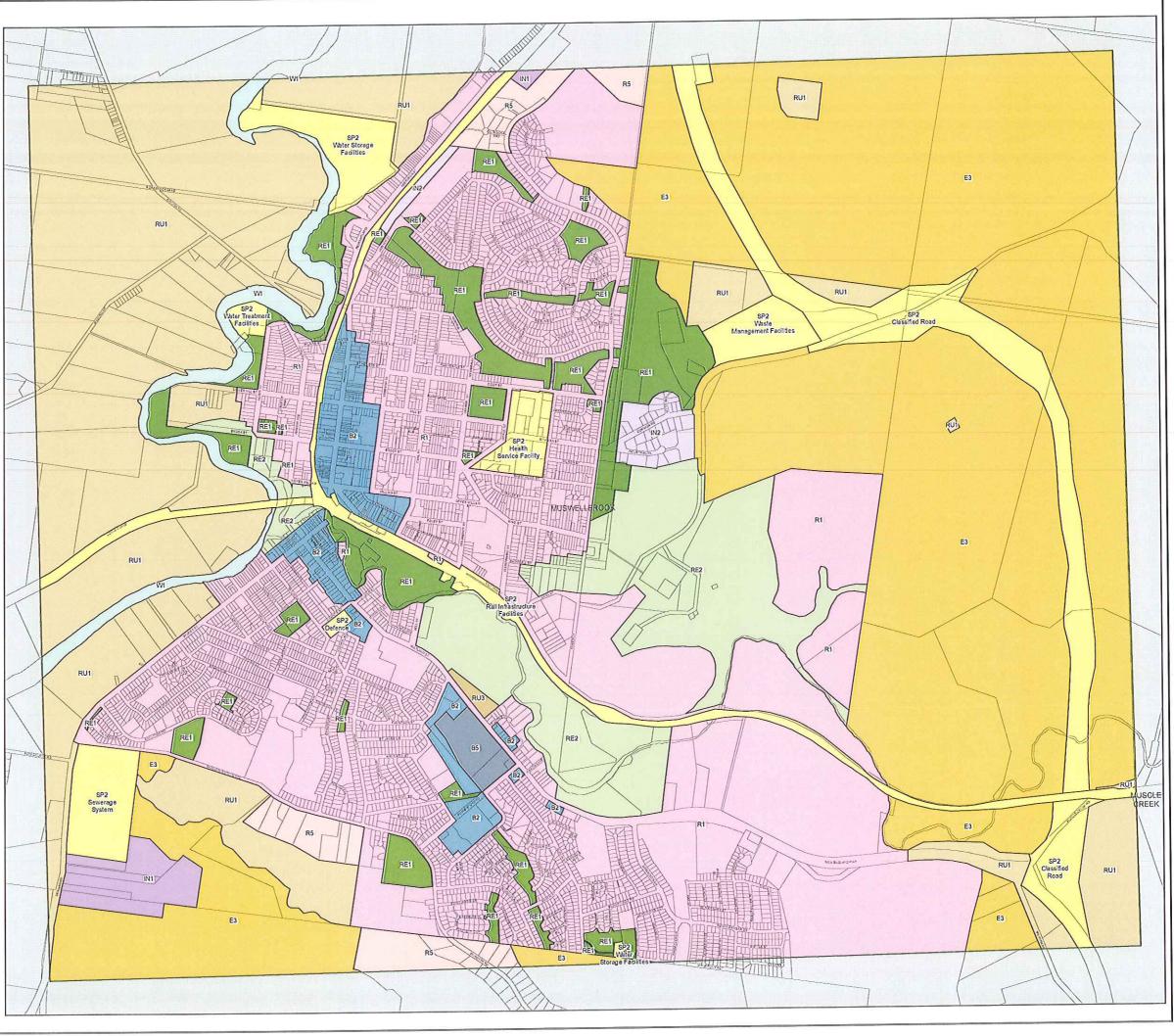
RU1 Primary Production


RU3 Forestry

SP2 Infrastructure

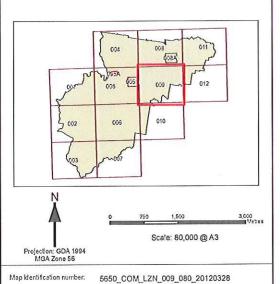
W1 Natural Waterways

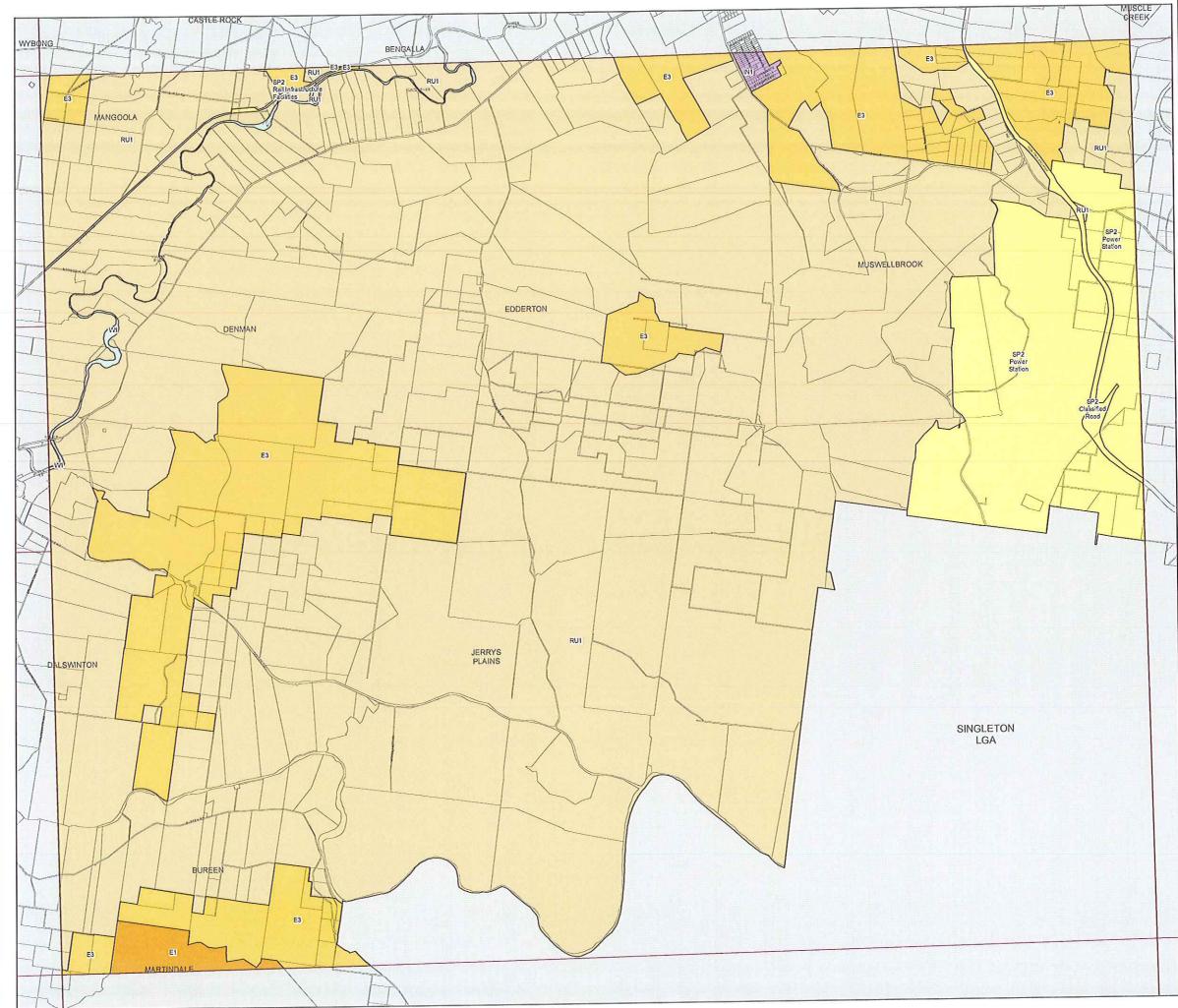






# B2 Local Centre E1 National Parks and Nature Reserves E3 Environmental Management IN1 General Industrial IN2 Light Industrial R1 General Residential R5 Large Lot Residential RE1 Public Recreation RE2 Private Recreation RU1 Primary Production RU3 Forestry RU5 Village SP2 Infrastructure W1 Natural Waterways Cadastre







shire council

Muswellbrook Local Environmental Plan 2009

Land Zoning Map - Sheet LZN\_011

### Zone

B2 Local Centre

E1 National Parks and Nature Reserves

E3 Environmental Management

IN1 General Industrial

IN2 Light Industrial

R1 General Residential

R5 Large Lot Residential

RE1 Public Recreation

RE2 Private Recreation

**RU1** Primary Production

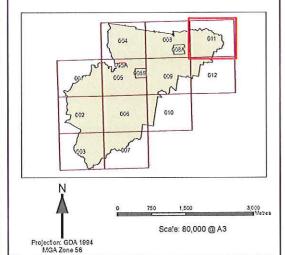
RU3 Forestry

RU5 Village

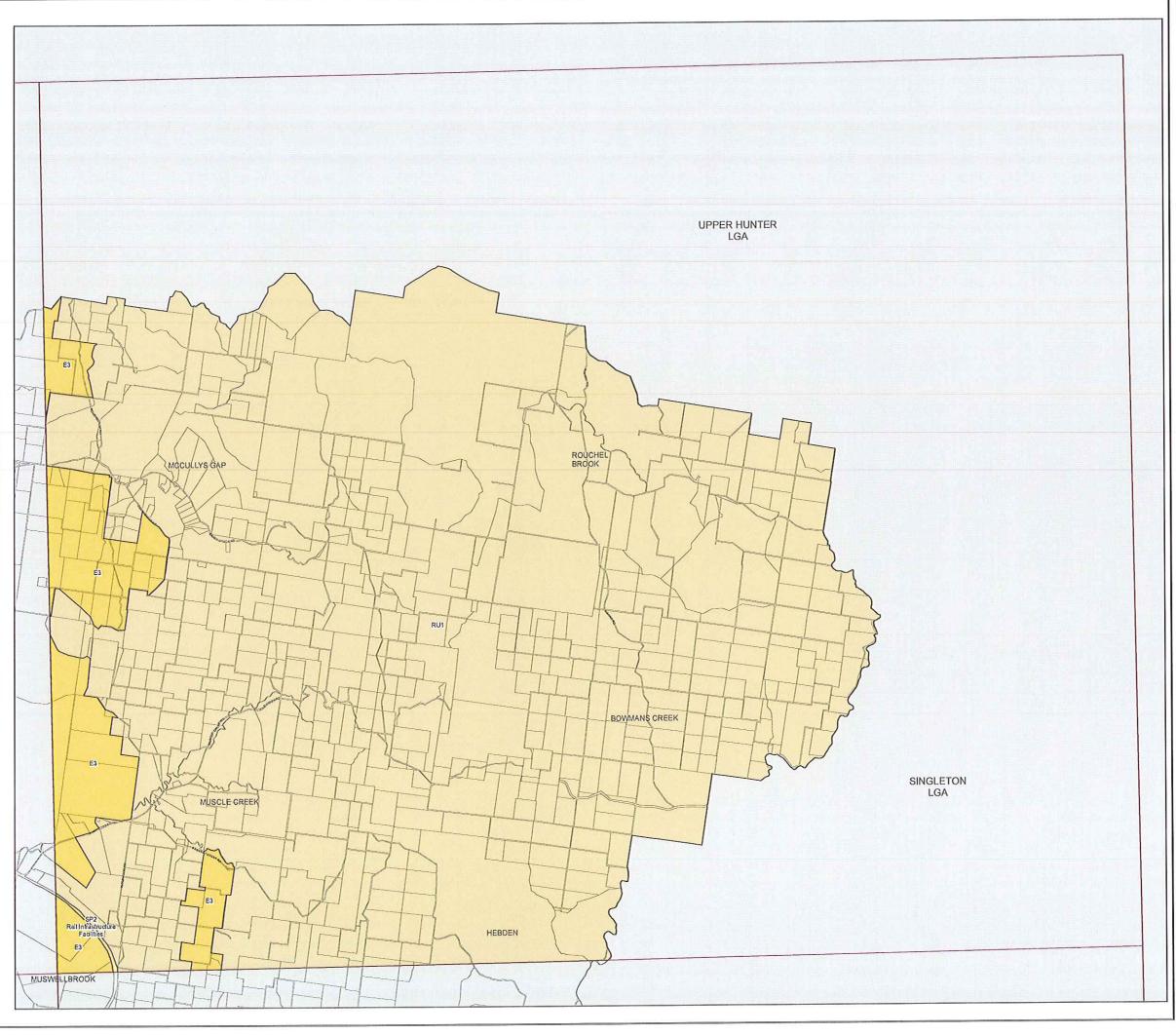
SP2 Infrastructure

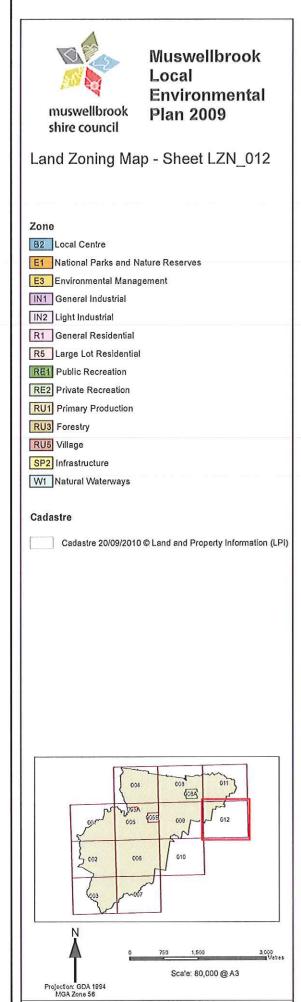
W1 Natural Waterways

Cadastre 20/09/2010 © Land and Property Information (LPI)

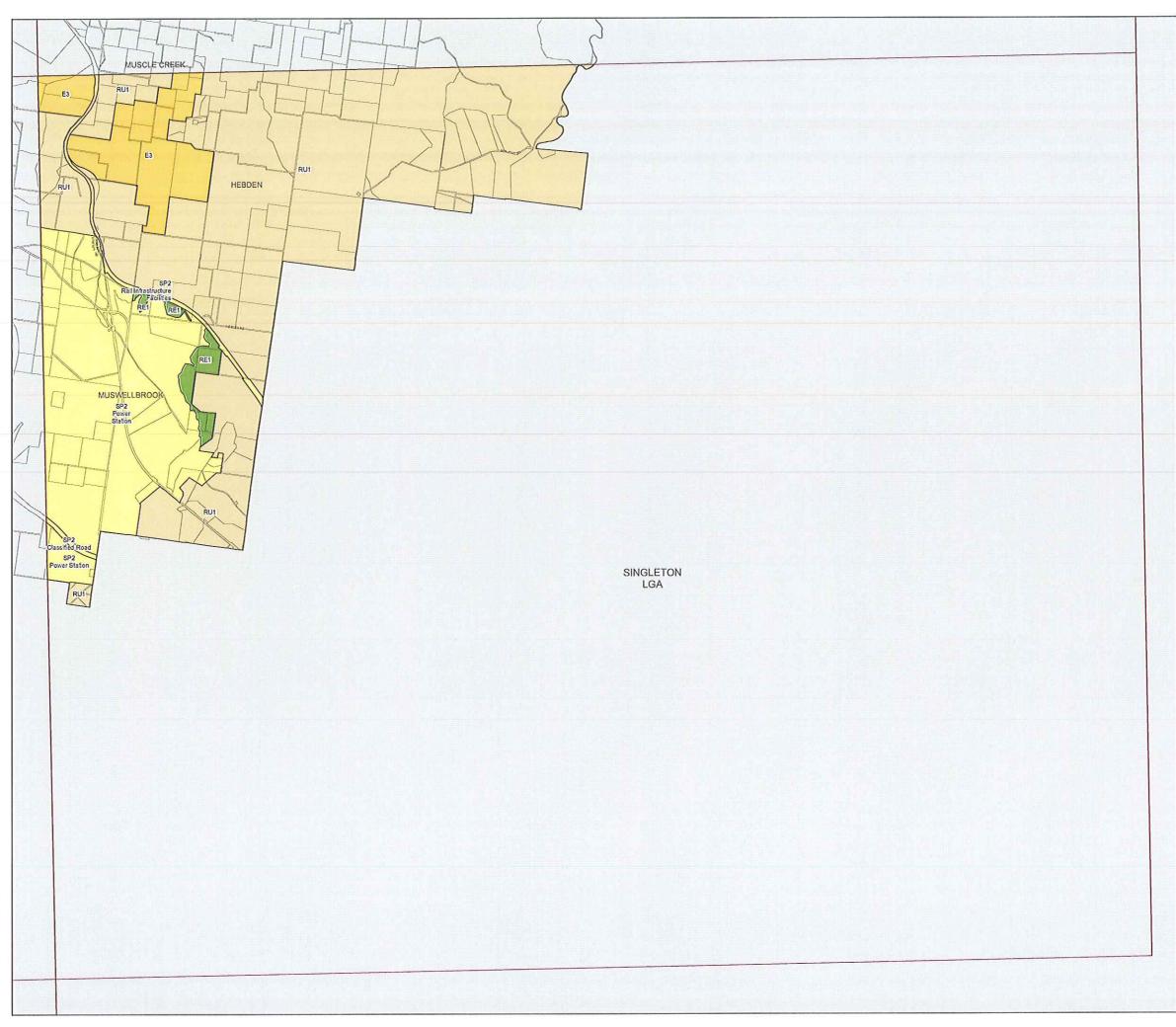


Map Identification number: 5650\_COM\_LZN\_011\_080\_20120328





Map Identification number: 6650\_COM\_LZN\_012\_080\_20120328

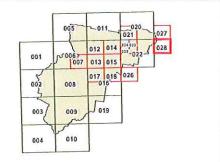





# Muswellbrook Local Environmental Plan 2009

# Land Zoning Map - Sheet LZN-028

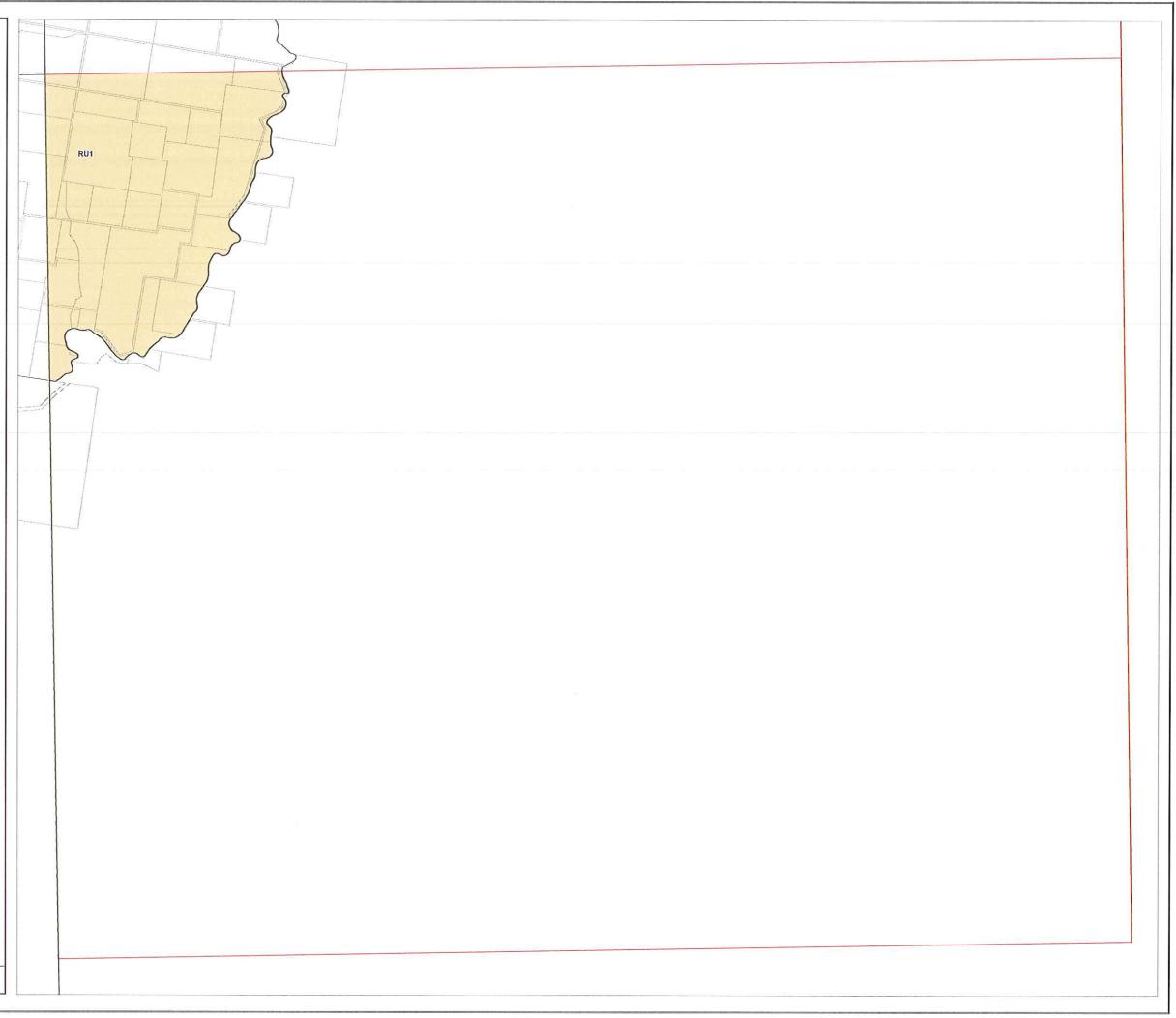


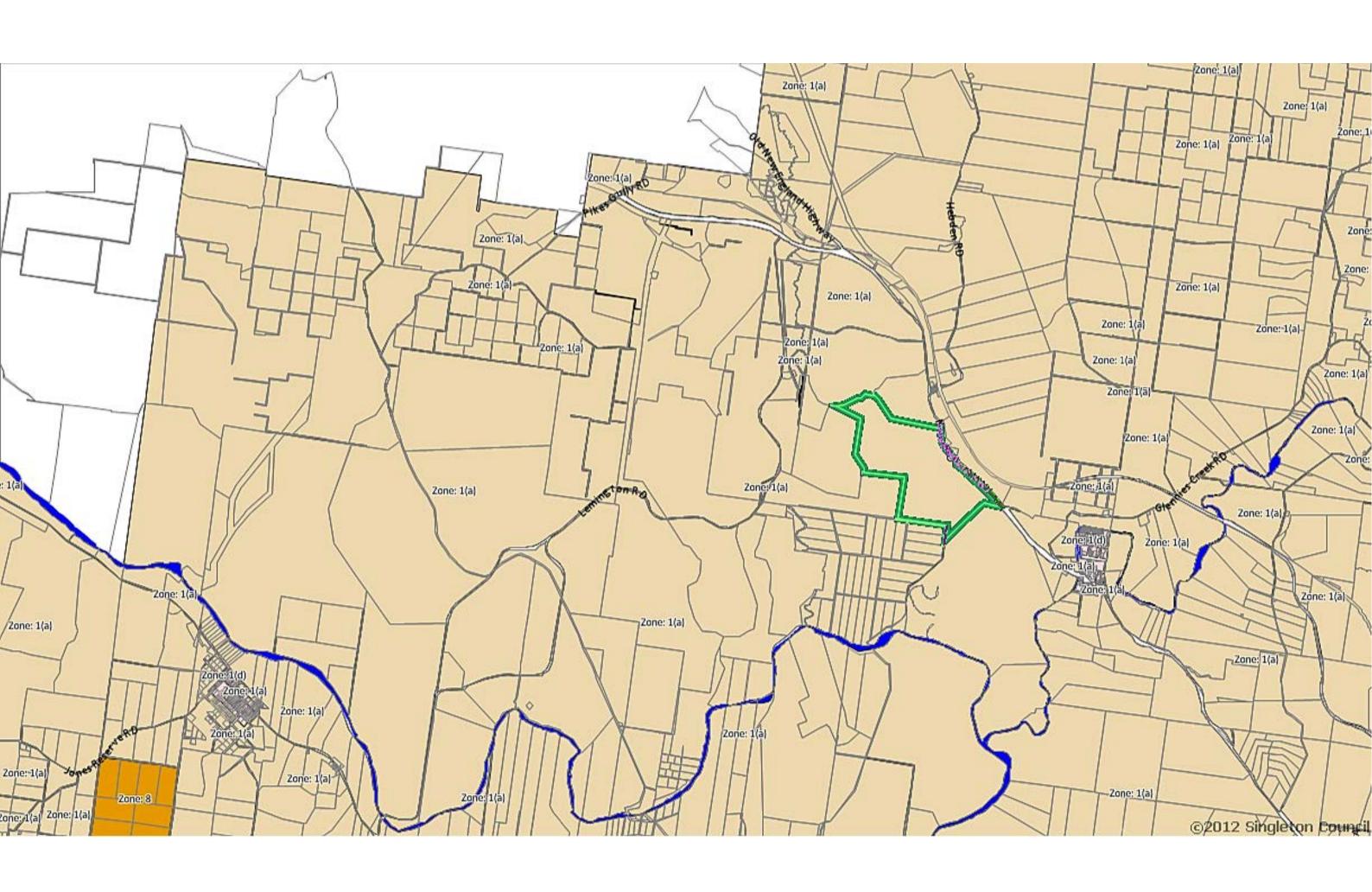




Map Identification Number:

5650\_COM\_LZN\_028\_040\_20090317





**ERM** has over 100 offices across the following countries worldwide

Australia Netherlands Argentina Peru Belgium Poland Brazil Portugal China Puerto Rico France Singapore Germany Spain Hong Kong Sri Lanka Hungary Sweden India Taiwan Thailand Indonesia UK Ireland USA Italy Japan Venezuela Korea Vietnam

Malaysia Mexico

## **Environmental Resources Management**

Building C, 33 Saunders Street Pyrmont NSW 2009 Locked Bag 24, Broadway NSW 2007

T: 61 2 8584 8888 F: 61 2 8584 8800 www.erm.com

